💐 INTELIUS

Background Report

Gregory B Westfall

Link to Report

Report Created

Feb 20, 2021

intelius.com/dashboard



Disclaimer

Intelius IS NOT A CREDIT REPORTING AGENCY ("CRA") FOR PURPOSES OF THE FAIR CREDIT REPORTING ACT ("FCRA"), 15 USC §§ 1681 et seq. AS SUCH, THE ADDITIONAL PROTECTIONS AFFORDED TO CONSUMERS, AND OBLIGATIONS PLACED UPON CREDIT REPORTING AGENCIES, ARE NOT CONTEMPLATED BY, NOR CONTAINED WITHIN, THESE TERMS.

You may not use any information obtained from this report in connection with determining a prospective candidate's suitability for:

Health insurance or any other insurance

Credit and/or loans

Employment

Education, scholarships or fellowships

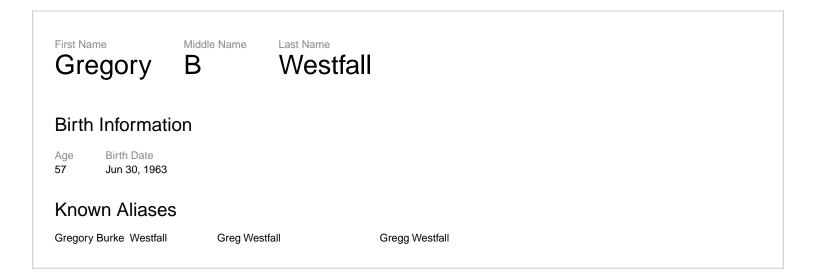
Housing or other accommodations

Benefits, privileges or services provided by any business establishment.

The information provided by this report has not been collected in whole or in part for the purpose of furnishing consumer reports, as defined in the FCRA. Accordingly, you understand and agree that you will not use any of the information you obtain from this report as a factor in: (a) establishing an individual's eligibility for personal credit, loans, insurance or assessing risks associated with existing consumer credit obligations; (b) evaluating an individual for employment, promotion, reassignment or retention (including employment of household workers such as babysitters, cleaning personnel, nannies, contractors, and other individuals); (c) evaluating an individual for educational opportunities, scholarships or fellowships; (d) evaluating an individual's eligibility for a license or other benefit granted by a government agency or (e) any other product, service or transaction in connection with which a consumer report may be used under the FCRA or any similar state statute, including, without limitation, apartment rental, check-cashing, or the opening of a deposit or transaction account. You also agree that you shall not use any of the information you receive through this report to take any "adverse action," as that term is defined in the FCRA; you have appropriate knowledge of the FCRA; and, if necessary, you will consult with an attorney to ensure compliance with these Terms.

Personal Information

This section contains known aliases, birth information, and potential imposters gleaned from public records.



JOBS

Company (Industry)	Job Title	Dates
Hill Gilstrap PC	Of Counsel	Jan 1, 2014
Law (Law Practice)	Attorney	Jan 1, 2014 - Apr 18, 2020
The Westfall Firm (Law Practice)	Attorney	Jan 1, 2014
910 Mallick Tower (Law)	Attorney	Aug 15, 2008
N/A (Legal Services)	Lawyer	Jan 1, 2008
N/A (Legal Services)	executive officer	N/A
N/A (Legal Services)	Chief Executive	N/A

EDUCATION

Attendance Dates	Qualification Type	University
Jan 1, 1990 - Dec 31, 1993	Doctor of Law (J.D.)	Texas Tech University School Of Law
Jan 1, 1988 - Dec 31, 1990	Bachelor of Business Administration (BBA)	The University Of Texas At Arlington
Jan 1, 1993 - Jan 1, 1993	law	Texas Tech University

POSSIBLE RELATIVES

Name	Age	Date of Birth
Mollee Bennett Westfall	52 (approx)	Jan 1, 1969 - Dec 31, 1969
Melissa Ann Westfall	37 (approx)	Jan 1, 1984 - Dec 31, 1984
Lisa Marie Westfall	30 (approx)	Jan 1, 1991 - Dec 31, 1991

POSSIBLE ASSOCIATES

Mary Faye Stauffer, 45 years old (approximate)

Phone Numbers	(817) 503-9488
	(817) 832-0029

Fenn Gibbs Stauffer, 41 years old (approximate)

Phone Numbers	(817) 821-8889
	(801) 244-8529
	(801) 292-4347
	(817) 220-9036
	(817) 244-8529
	(817) 269-2097
	(817) 292-4347
	(817) 503-9488
	(817) 514-9324
	(817) 605-0031
	(817) 808-6838
	(817) 808-8588
	(817) 891-8450
	(817) 561-0810

Arturo B Rios, 61 years old (approximate)

Phone Numbers	(817) 246-4787
	(817) 246-6511
	(817) 386-2726
	(817) 901-1124

Sylvia Donias, 57 years old (approximate)

Phone Numbers	(817) 246-4787
Flione Numbers	(017) 240-4707
	(817) 246-6511
	(817) 479-3456
	(817) 503-2356
	(817) 656-0631
	(817) 790-1295
	(817) 989-2958
	(714) 547-0943
	(714) 547-8913

Phone Numbers

(817) 246-4787 (817) 246-6511 (817) 386-2726 (817) 901-1124

Jason Scott Bennett, 49 years old (approximate)

Phone Numbers

(202) 256-5028 (214) 220-7759 (214) 953-6425 (321) 501-4771 (321) 961-2150 (817) 207-8008 (806) 797-7425

RELATED LINKS

http://www.linkedin.com/in/gregwestfall http://www.avvo.com/attorneys/48161/experience.html http://www.amazon.com/wishlist/21P8UM2G5G1T7 http://tfid.tamu.edu/CountyDocuments/Region8/8th%20Administrative%20Region%20Death%20Penalty%20Counsel.pdf http://www.ticklethewire.com/wp-content/uploads/2008/10/holyland-defense10-13.pdf http://www.tccdla.com/ECFSAccessReport.aspx http://www.mahoninn.org/MemberBios/MemberID81.htm http://www.yourhonor.com/dwi/sbm/updates/2005CCAUpdate.pdf http://www.tcdla.com/voiceforthedefense/voicearchives/2009/Oct09.pdf http://www.gregwestfall.com/pdf%20files/COURT%20OF%20CRIMINAL%20APPEALS%20UPDATE%202006%20FINAL.pdf http://www.tarrantcounty.com/ecdc1/lib/ecdc1/8thAdministrativeRegionDeathPenaltyCounselJan2010.pdf https://www.linkedin.com/in/gregwestfall http://www.avvo.com/attorneys/_-48161.html https://www.avvo.com/amp/attorneys/48161.html https://www.avvo.com/attorneys/76107-tx-gregory-westfall-48161.html http://www.tarrantcounty.com/ecdc1/lib/ecdc1/8thAdministrativeRegionDeathPenaltyCounse10-09.pdf https://www.linkedin.com/school/texas-tech-university-school-of-law/

SOCIAL SECURITY NUMBER

Issued Years	2001
Issued Location	TEXAS

Contact Information

This section contains phone numbers, previous phone number and email addresses associated with Gregory B Westfall.

POSSIBLE PHONE NUMBERS

(512) 422-3309

Phone Carrier

New Cingular Wireless Pcs Llc - II (at&t Mobility) Line Type Mobile Carrier Location Austin, TX 78610 Prepaid No

POSSIBLE EMAILS

gregory.westfall@gmail.com greg.westfall@yahoo.com mbwestfall@aol.com kate@bennettshome.com g.westfall@wpc-lawfirm.com sales@wpc-lawfirm.com westfall.greg@yahoo.com greg.westfall@hotmail.com mbwestfall@charter.net gwestfall@hillgilstrap.com support@wpc-lawfirm.com gregory.westfall@yahoo.com gwestfall@comcast.net westfall@wpcfirm.com greg@westfallfirm.com admin@wpc-lawfirm.com Possible data may include FAA pilot licenses and DEA licenses for prescribing controlled pharmaceuticals.

Our extensive public records search did not uncover licenses information for Gregory B Westfall.

There are 618,660 FAA certified pilots in the U.S. That's less than 0.2% of the population. So, if FAA license information doesn't show up here, Gregory B Westfall may not have one.

Location Information

This section includes all of the locations related to this person. Locations listed may include current residence, past residences, and places of work.

415 Hazelwood Dr W, Fort Worth, TX 76107-1579

Dates Seen At Address Jun 28, 2020 - Feb 17, 2021 Subdivision Rivercrest Classification Residential

Address Type

(817) 737-6374

Street Address Contains a Valid Primary Number Range

Is Deliverable Yes Is Receiving Mail Yes

POSSIBLE NEIGHBORS

Neighbors for 415 Hazelwood Dr W, Fort Worth, TX, 76107

TX, 76107

Tom Farris

Neighbor Address:

Age:	76 (approx)	Date of Birth:	Feb 21, 1943 - Feb 20, 1944
Neighbor Address:	417 Hazelwood Dr W, Fort Worth, TX, 76107	Phone Number:	(817) 732-5629
Darlene Cullen			
Age:	78 (approx)	Date of Birth:	Feb 21, 1941 - Feb 20, 1942
Neighbor Address:	417 Hazelwood Dr W, Fort Worth, TX, 76107	Phone Number:	(817) 763-5538
Linda Whitehead			
Age:	63 (approx)	Date of Birth:	Feb 21, 1956 - Feb 20, 1957
Neighbor Address:	424 Hazelwood Dr W, Fort Worth, TX, 76107	Phone Number:	(817) 377-8692
Jennifer Needham			
Age:	100 (approx)	Date of Birth:	Feb 21, 1919 - Feb 20, 1920
Neighbor Address:	403 Hazelwood Dr W, Fort Worth, TX, 76107	Phone Number:	(817) 731-7316
Philip K Thomas			
Age:	100	Date of Birth:	Dec 17, 1920

432 Hazelwood Dr W, Fort Worth, Phone Number:

Assets

This section includes assets information that we have found on this person. Possible data may include properties owned, watercrafts owned and vehicles owned or driven.

CURRENTLY OWNED PROPERTIES

		Current Owner	
Rivercrest Add			
		Mollee Westfall	
415 Hazelwood Dr W Fort Worth, Texas, 76 ²	107	Gregory B Westfall Jun 30, 2020	
4 beds 4440 sq/ft		5011 50, 2020	
Assessed Value	Mortgage Amount	Sale Amount	Tax Amount
\$491,978.00	\$100,000.00	\$269,325.00	\$13,533.81
2019	May 29, 2003	Jun 22, 2020	2019
operty Details			
drooms	Living Sq. Ft	Land Sq. Ft	Year Built
	4440	12342	1952
N#	Туре		
451433	Single Family Residence/Town- house		
operty Value			
nd Value	Improvement Value	Assessed Value (2019)	Tax Amount (2019)
50,000.00	\$141,978.00	\$491,978.00	\$13,533.81
wnership History			
urrent Owner			
regory B Westfall			
ollee B Westfall			
y 29, 2003			
vnership Details			
cument Number	203190504	Universal Land Use	Single Family Residence
operty Indicator	Single Family Residence/Town- house	Sale Date	May 9, 2003
cording Date	May 29, 2003	Absentee Indicator	Situs Address Taken From Sales Transaction - Determined Owner Occupied
sidential Model Indicator	Based On Zip Code and Value Property is Residential	Deed Securities Category	Residential (Modeled)
e Company	FIDELITY NATIONAL TITLE	Owner	Gregory B Westfall

Owner Relationship Type

Mortgage Information

Mortgage Date Mortgage Due Date Mortgage Amount Mortgage Loan Type

Mortgage Information

Mortgage Date Mortgage Due Date Mortgage Amount Mortgage Loan Type

Mortgage Information

Mortgage Date Mortgage Due Date Mortgage Amount Mortgage Loan Type

Mortgage Information

Mortgage Date Document Number Mortgage Loan Type

Mortgage Information

Mortgage Date Mortgage Due Date Mortgage Amount Mortgage Loan Type

Mortgage Information

Mortgage Date Mortgage Due Date Mortgage Amount Mortgage Loan Type

Mortgage Information

Mortgage Date Mortgage Due Date Mortgage Amount Mortgage Loan Type

Mortgage Information

Mortgage Date Mortgage Due Date Mortgage Amount Mortgage Loan Type

Husband/Wife

Jun 22, 2020

Jul 1, 2050

\$399,000.00

Conventional

Jan 25, 2016

Feb 1, 2031

\$200,000.00

Conventional

Jan 25, 2016

Feb 1, 2031

\$200,000.00

Conventional

Sep 21, 2006

206315103

Conventional

Oct 22, 2004

Nov 1, 2019

\$199,600.00

Conventional

May 9, 2003

Jun 1, 2018

\$100,000.00

Conventional

May 9, 2003

Jun 1, 2018

\$105,166.00

Conventional

May 9, 2003

Jun 1, 2018

\$100,000.00

Conventional

Texas, 76107Mollee B Westfall 415 Hazelwood Dr W, Fort Worth, Texas, 76107

Recording Date Document Number Mortgage Term Mortgage Deed Type

> Recording Date Document Number Mortgage Term Mortgage Deed Type

> Recording Date Document Number Mortgage Term Mortgage Deed Type

> Recording Date Mortgage Amount Mortgage Deed Type

> Recording Date Document Number Mortgage Term Mortgage Deed Type

> Recording Date Document Number Mortgage Term Mortgage Deed Type

> Recording Date Document Number Mortgage Term Mortgage Deed Type

> Recording Date Document Number Mortgage Term Mortgage Deed Type

Jun 30, 2020 220153549 30 Years Deed Of Trust

Jan 29, 2016 216019041 15 Years Deed Of Trust

Jan 29, 2016 216019041 15 Years Deed Of Trust

Oct 9, 2006 \$100,000.00 Deed Of Trust

Oct 28, 2004 204338319 15 Years Deed Of Trust

Jun 9, 2003 203202959 15 Years Deed Of Trust

May 29, 2003 203190503 15 Years Deed Of Trust

May 29, 2003 203190504 15 Years Deed Of Trust Aug 23, 1996

Ownership Details

Universal Land Use Sale Date Absentee Indicator Sale Amount Owner

Single Family Residence Aug 21, 1996 **Owner Occupied** \$269,325.00 Current 415 Hazelwood Dr W, Fort Worth, Texas, 76107

Aug 21, 1996

Aug 23, 1996

\$269,325.00

Texas, 76107

Gregory Westfall

Mollee B Westfall

Based On Zip Code and Value

415 Hazelwood Dr W, Fort Worth,

Mcgown Jule G & Suzanne S

Property is Residential

Property Indicator Recording Date Residential Model Indicator Title Company Seller

Resale New Construction

Deed Securities Category

Owner Relationship Type

Absentee Indicator

Title Company

Single Family Residence Aug 23, 1996 Property is Residential RATTIKIN TITLE CO. Mcgown Jule G & Suzanne S

Previous Owner

Gregory Westfall Mollee B Westfall

Aug 23, 1996

Ownership Details

Sale Date Recording Date

Residential Model Indicator

Sale Amount Owner

Seller

Mortgage Information Mortgage Date Aug 23, 1996 Recording Date Mortgage Amount \$202.500.00 Mortgage Loan Type Mortgage Deed Type Deed Of Trust

Previous Owner

Current Owner

Aug 23, 1996

Ownership Details

Universal Land Use
Sale Date
Absentee Indicator
Sale Amount
Owner

Single Family Residence Aug 21, 1996 **Owner Occupied** \$269,325.00 Current Owner

415 Hazelwood Dr W, Fort Worth, Texas, 76107

Property Indicator Recording Date Residential Model Indicator Title Company Seller

Single Family Residence Aug 23, 1996 Property is Residential RATTIKIN TITLE CO. Mcgown Jule G & Suzanne S

Situs Address Taken From Sales Transaction - Determined Owner Occupied Resale, Mortgaged Purchase, Residential (Modeled) RATTIKIN TITLE CO.

Husband/Wife

Resale

Aug 23, 1996 Conventional

Joing Sq. FtLand Sq. FtYear BultAPN#134441601619971345Single Family Residence/Town- ious and the set of the	Currently Owned Property #2					
S265 County Road 377 Lista agrit 1344 agrit Assessed Value S25,570.00 Mortgage Amount 2285.000.00 Jun 6, 2014 Assessed Value S25,570.00 S285.000.00 S7,031.77 S25,570.00 S285.000.00 S7,031.77 S25,570.00 S285.000.00 S7,031.77 S25,570.00 S285.000.00 S7,031.77 S26,570.00 S285.000.00 S7,031.77 S26,570.00 S285.000.00 S7,031.77 S26,570.00 S285.600.00 S35.570.00 S26,580.00 S35,580.00 S325,570.00 S26,580.00 S35,580.00 S213.000 S27,70.00 S213.000 S213.000.00 S28,680.00 S35,580.00 S213.000 S22,570.00 S213.000 S213.000.00 S213.200 S223.000 S270.100.00 S302.730.00 S212.200.00 S223.000.00 S270.100.00 S302.730.00 S213.200 S225.570.00 S302.730.00 S302.730.00 S213.200 S223.000 S270.100.00 S302.730.00 S213.200 S225.570.00 S302.730.00 S302.730.00 S214.1000 S325.570.00 <	Lorenzo Sterling Abs 858					
1444 sqftAssessed ValueMortgap AnountTax Anount3285,570.003295,000.0037,031.7722003003200Assessed ValueAnna Sq. FtLind Sq. FtLand Sq. Ft1387134513671345Yoo330,000325,570.00Statu13971345Yoo330,000325,570.00Statu335,570.0057,031.77Yoo330,000321,380.00Statu20192010Statu20152012Statu2016201320132014201620132014201620132014201620132014201620132014201620132014201620132014201620132014201620132014201620132014201620142016201620132014201620142016201620152017201620162017302,730.00201720162016201820162016201920162016201920162016201020162016201320142016201420162016201520162016201620162016201720162016 <t< th=""><th colspan="2"></th><th colspan="2">Mollee Westfall</th></t<>			Mollee Westfall			
\$285,570.00 \$290,000,00 \$7,01.77 2020 Jun 6, 2014 2020 Property Details Jun 6, 2014 2020 Jing Su, Fi Land Sq. Fi Year Built AFN# 1344 1160416 1997 13455 Srighe Fimily Residence Town	1344 sq/ft					
Joing Sq. FtLand Sq. FtYear BultAPN#134441601619971345Single Family Residence/Town- ious and the set of the	\$325,570.00	\$295,000.00		\$7,031.77		
Joing Sq. FtLand Sq. FtYear BultAPN#134441601619971345Single Family Residence/Town- ious and the set of the	Property Details					
Type Single Family Residence/Town- touse Improvement Value Assessed Value (2020) Tax Amount (2020) Sade, 690,00 \$38,680,00 \$325,570.00 \$7,031.71 Assessed Value Sade, 500,00 \$215,330,00 \$213,860,00 \$213,990,00 Value 2019 2011 2012 2012 \$213,990,00 207 2020 \$221,390,00 \$213,990,00 \$213,990,00 \$215,230,00 \$213,990,00 2013 2014 2016 2017 2018 \$212,730,00 \$302,730,00 2019 2020 \$222,920,00 \$228,980,00 \$270,190,00 \$302,730,00 2019 2020 \$200,00 \$325,570,00 \$302,730,00 \$302,730,00 Current Owner Current Owner Save Set Set Set Set Set Set Set Set Set Se	Living Sq. Ft	Land Sq. Ft		Year Built	APN#	
Property Value Improvement Value Assessed Value (2020) Tax Amount (2020) 5286,890.00 536,680.00 5325,570.00 57,031.77 Assessed Value 2007 2009 2011 2012 57,640.00 535,110.00 5215,930.00 5213,890.00 5213,990.00 2013 2014 2015 2017 2018 581,2730.00 5222,920.00 5226,080.00 5270,190.00 5302,730.00 2019 202 202 5270,190.00 5302,730.00 2037,840.00 5325,570.00 5270,190.00 5302,730.00 Conversing History Segony Westfall Molece Kvestfall Assessed Value (2000) Single Family Residence/Town-house Single Fa				1997	13455	
and Value Improvement Value Assessed Value (2020) Tax Amount (2020) \$286,890.00 \$38,680.00 \$325,570.00 \$7,031.77 Assessed Value 2007 201 2012 \$7,640.00 \$35,110.00 \$215,300.00 \$213,660.00 \$213,980.00 \$212,730.00 \$222,920.00 \$228,080.00 \$270,190.00 \$302,730.00 \$212,730.00 \$222,920.00 \$228,080.00 \$270,190.00 \$302,730.00 \$212,730.00 \$222,920.00 \$229,080.00 \$270,190.00 \$302,730.00 \$200 \$229,080.00 \$270,190.00 \$302,730.00 \$201 \$229,080.00 \$270,190.00 \$302,730.00 \$201 \$220,920.00 \$229,080.00 \$270,190.00 \$302,730.00 \$201 \$200 \$220,920.00 \$21,600.00 \$302,730.00 \$201 \$200 \$21,600.00 \$302,730.00 \$302,730.00 \$201 \$200 \$220,920.00 \$21,600.00 \$302,730.00 \$201 \$200,920 \$21,600.00 \$302,730.00 \$302,730.00 \$201 \$200,920 \$200,920 \$200,92						
\$288,680.00 \$38,680.00 \$325,570.00 \$7,031.77 Assessed Value 2007 2009 2010 2011 2012 2007 2009 \$215,930.00 \$213,860.00 \$213,990.00 \$213,990.00 \$213,290.00 \$223,920.00 \$222,920.00 \$223,080.00 \$270,190.00 \$302,730.00	Property Value					
Nesessed Value 2007 - 2029 207 2 009 2010 2011 2012 \$7,640.00 \$35,110.00 \$215,930.00 \$213,860.00 \$213,990.00 2013 2014 2016 2017 2018 \$212,730.00 \$222,920.00 \$228,080.00 \$270,190.00 \$302,730.00 2020 \$307,840.00 \$325,570.00 Current Owner Gregory Westfall Molee Westfall Mol	Land Value		alue			
2007 - 2020 200 - 2010 - 2011 - 2012 207 0 S35,110.00 \$215,930.00 - \$213,860.00 \$213,960.00 2013 2014 - 2016 - 2017 - 2018 2018 2121,2730.00 \$222,920.00 \$228,080.00 - \$227,0190.00 2019 202- 201	\$200,090.00	\$36,060.00		\$323,370.00	\$7,031.77	
20072009201020112012\$7,640.00\$35,110.00\$215,930.00\$213,860.00\$213,990.0020132014201620172018\$212,730.00\$222,920.00\$222,920.00\$302,730.00\$209200\$225,070.00\$302,730.00\$305,740.00\$325,570.00\$325,570.00Current OwnerGregory WestfallMollee WestfallMollee WestfallJun 6, 2014Single Family Residence/Town- houseSingle Family Residence/Town- houseSingle Family ResidenceProperty IndicatorSingle Family Residence/Town- houseSale DateJun 2, 2014Resale New ConstructionResaded Saccurities CategoryResidential (Model IndicatorResaled On Zip Code and Value Property is Residential Molee/ Westfall Molee/ Saccurities CategoryResidential (Model IndicatorResaled On Zip Code and Value Property is Residential Molee/ Westfall Molee/ We	Assessed Value					
\$7,640.00\$35,11.00\$215,930.00\$213,860.00\$213,990.0020132014201620172018\$221,230.00\$222,920.00\$228,080.00\$270,190.00\$302,730.002019202\$307,840.00\$325,77.00\$70,190.00\$70,190.00Ownership HistoryCurrent OwnerGregory WestfallMollee Westfall\$10gle Family Residence/Town- houseMollee Westfall $Jun 2, 2014$ Resale New ConstructionResaleDiversal Land Use $Jun 2, 2014$ Resale New ConstructionResaleRecording Date $Jun 2, 2014$ Resale New ConstructionResaleDec 9, 2009Residential Model IndicatorResale On Zip Code and Value Property Is Residential MoleeResale New ConstructionResale Resale IndicatorDec Securities CategoryResidential (Modeled led led led category Property Is Residential MoleeResale New ConstructionResale Resale IndicatorDec Securities CategoryResidential (Modeled led led led led led led led led le		2009	2010	2011	2012	
\$212,730.00 \$222,920.00 \$228,080.00 \$270,190.00 \$302,730.00 2019 2020 \$305,570.00 \$302,730.00 \$302,730.00 Ownership History Current Owner Gregory Westfall Mollee Westfall Jun 6, 2014 Single Family Residence Single Family Residence/Town- house Diversal Land Use Single Family Residence Property Indicator Single Family Residence/Town- house Sale Date Jun 2, 2014 Resale New Construction Resale Recording Date Dec 9, 2009 Residential Model Indicator Based On Zip Code and Value Property is Residential Molee Westfall Molee	\$7,640.00					
2019 2020 \$307,840.00 \$325,570.00 Ownership Histor: Current Owner Gregory Westfall Mollee Westfall Sumership Details Dwnership Details Jun 2, 2014 Resale New Construction Sale Date Jun 2, 2014 Resale New Construction Recording Date Dec 9, 2009 Residential Model Indicator Deced Securities Category Residential (Modeled) Owner Gregory Westfall Woner Gregory Westfall Jun 2, 2014 Resale New Construction Resale Recording Date Dec 9, 2009 Residential Model Indicator Based On Zip Code and Value Property is Residential Ded Securities Category Residential (Modeled) Owner Gregory Westfall Mollee Westfall Mollee Westfall Mollee Westfall	2013			2017		
\$325,70.00 Ownership History Current Owner Gregory Westfall Mollee Westfall Jun 6, 2014 Dwnership Details Jniversal Land Use Single Family Residence Jun 2, 2014 Resale New Construction Recording Date Dec 9, 2009 Residential Model Indicator Based On Zip Code and Value Property is Residential Ded Securities Category Residential (Modeled) Owner Gregory Westfall Mollee Westfall Mollee Westfall	\$212,730.00	\$222,920.00	\$228,080.00	\$270,190.00	\$302,730.00	
Ownership History Current Owner Gregory Westfall Mollee Westfall Jun 6, 2014 Ownership Details Jniversal Land Use Single Family Residence Jun 2, 2014 Resale New Construction Sale Date Jun 2, 2014 Recording Date Dec 9, 2009 Dec Source Residential Model Indicator Deed Securities Category Residential (Modeled) Owner Gregory Westfall Mollee Westfall	2019					
Current Owner Gregory Westfall Mollee Westfall Jun 6, 2014 Ownership Details Universal Land Use Single Family Residence Jun 2, 2014 Resale New Construction Recording Date Dec 9, 2009 Residential Model Indicator Based On Zip Code and Value Property is Residential Deed Securities Category Residential (Modeled) Owner Gregory Westfall Mollee Westfall Mollee Westfall	\$307,840.00	\$325,570.00				
Gregory Westfall Mollee Westfall Jun 6, 2014Dwnership DetailsJniversal Land UseSingle Family ResidenceJniversal Land UseSingle Family ResidenceProperty IndicatorSingle Family Residence/Town- houseSale DateJun 2, 2014Resale New ConstructionRecording DateDec 9, 2009Residential Model IndicatorDec Securities CategoryResidential (Modeled)OwnerGregory Westfall 415 Hazelwood Dr W, Fort Worth, Texas, 76107Single Family Residence/Town- house	Ownership History	ý				
Gregory Westfall Mollee Westfall Jun 6, 2014Dwnership DetailsJniversal Land UseSingle Family ResidenceJniversal Land UseSingle Family ResidenceProperty IndicatorSingle Family Residence/Town- houseSale DateJun 2, 2014Resale New ConstructionRecording DateDec 9, 2009Residential Model IndicatorDec Securities CategoryResidential (Modeled)OwnerGregory Westfall 415 Hazelwood Dr W, Fort Worth, Texas, 76107Single Family Residence/Town- house	Current Owner					
Jniversal Land UseSingle Family ResidenceProperty IndicatorSingle Family Residence/Town- houseSale DateJun 2, 2014Resale New ConstructionResaleRecording DateDec 9, 2009Residential Model IndicatorBased On Zip Code and Value Property is ResidentialDeed Securities CategoryResidential (Modeled)OwnerGregory Westfall Mollee Westfall 415 Hazelwood Dr W, Fort Worth, Texas, 76107	Gregory Westfall Mollee Westfall Jun 6, 2014					
Sale DateJun 2, 2014Resale New ConstructionResaleSale DateDec 9, 2009Residential Model IndicatorBased On Zip Code and Value Property is ResidentialDeed Securities CategoryResidential (Modeled)OwnerGregory Westfall Mollee Westfall 415 Hazelwood Dr W, Fort Worth, Texas, 76107	Ownership Details					
Recording DateDec 9, 2009Residential Model IndicatorBased On Zip Code and Value Property is ResidentialDeed Securities CategoryResidential (Modeled)OwnerGregory Westfall Mollee Westfall 415 Hazelwood Dr W, Fort Worth, Texas, 76107	Universal Land Use	Single Family F	Residence	Property Indicator		
Deed Securities Category Residential (Modeled) Owner Gregory Westfall Mollee Westfall 415 Hazelwood Dr W, Fort Worth, Texas, 76107	Sale Date Recording Date				Based On Zip Code and Value	
	Deed Securities Category	Residential (Mo	odeled)	Owner	Gregory Westfall Mollee Westfall 415 Hazelwood Dr W, Fort Worth,	
	Owner Relationship Type	Husband/Wife		Seller	Record Owner	

Mortgage Information

Mortgage Date	Jun 2, 2014	Recording Date	Jun 6, 2014
Mortgage Due Date	Jun 1, 2024	Document Number	1206
Mortgage Amount	\$295,000.00	Mortgage Term	10 Years
Mortgage Loan Type	Conventional	Mortgage Deed Type	Deed Of Trust
Deed Information			

Document Type	Deed	Registry Entry Date	Dec 9, 2009
Transaction Type	Nominal	Batch ID	20100825
Batch Sequence	00430		

Previous Owner

Rody L Ryon Jan 1, 2007 - Dec 31, 2007

Ownership Details

Universal Land Use	Ranch	Property Indicator	Agricultural
Owner	Rody L Ryon 1702 Water Lily Dr, Southlake, Texas, 76092		

Previous Owner

Gregory Westfall Mollee Westfall

Dec 4, 2003

Ownership Details

Universal Land Use	Forest	Property Indicator	Agricultural
Recording Date	Dec 4, 2003	Absentee Indicator	Absentee(Mail And Situs Not =)
Residential Model Indicator	Property is Not Residential	Owner	Gregory Westfall Mollee Westfall 415 Hazelwood Dr W, Fort Worth, Texas, 76107

Seller

Record Owner

Previous Owner

Rody L Ryon Dec 4, 2003

Ownership Details

Universal Land Use	Farms	Property Indicator	Agricultural
Resale New Construction	Resale	Recording Date	Dec 4, 2003
Absentee Indicator	Absentee(Mail And Situs Not =)	Residential Model Indicator	Property is Not Residential
Deed Securities Category	Resale	Owner	Rody L Ryon 1702 Water Lily Dr, Southlake, Texas, 76092
Seller	Record Owner		

Deed Information

Document Type

Dec 4, 2003

nsaction Type ch Sequence	Resale 05250	Batch ID	20090915
evious Owner			
Gregory Westfall			
Iollee Westfall			
ec 4, 2003			
wnership Details			
niversal Land Use	Farms	Property Indicator	Agricultural
lecording Date	Dec 4, 2003	Absentee Indicator	Absentee(Mail And Situs Not =)
tesidential Model Indicator	Property is Not Residential	Owner	Gregory Westfall Mollee Westfall 415 Hazelwood Dr W, Fort Worth, Texas, 76107
eller	Record Owner		
Lorenzo Sterling Surv 5286 County Road 33		Current Owner Gregory Westfall Mollee Westfall	
Dublin, Texas, 76446		Jun 17, 2014	
Assessed Value	Mortgage Amount	Sale Amount	Tax Amount
\$176,760.00	\$335,000.00	\$418,750.00	\$3,197.68
2020	Dec 23, 2009	Jun 2, 2014	2020
haa astu Dataila			
Property Details and Sq. Ft	APN#	Туре	
138796	R000064041	Agricultural	
		- <u></u>	
Property Value			
and Value	Assessed Value (2020)	Tax Amount (2020)	

\$176,760.00

Assessed Val \$176,760.00 \$3,197.68

Assessed Value

2008 - 2020				
2008	2009	2010	2011	2012
\$83,790.00	\$83,790.00	\$83,790.00	\$83,790.00	\$83,790.00
2013	2014	2015	2016	2017
\$99,830.00	\$99,830.00	\$107,850.00	\$107,850.00	\$125,830.00
2018	2019	2020		
\$155,830.00	\$176,760.00	\$176,760.00		

Ownership History

Current Owner

Gregory Westfall

Mollee Westfall

Dec 23, 2009

Ownership Details

Document Number	6060	Universal Land Use	Agricultural (NEC)
Sale Code	Empty or Estimated	Property Indicator	Agricultural
Sale Date	Dec 7, 2009	Resale New Construction	Resale
Recording Date	Dec 23, 2009	Absentee Indicator	Absentee(Mail And Situs Not =)
Residential Model Indicator	Based On Zip Code and Value Property is Residential	Deed Securities Category	Residential (Modeled)
Sale Amount	\$418,750.00	Title Company	LAWYERS TITLE
Owner	Gregory Westfall Mollee Westfall 415 Hazelwood Dr W, Fort Worth, Texas, 76107	Owner Relationship Type	Husband/Wife
Seller	Ryon Rody L & Beverly H		
Mortgage Information			
Mortgage Date	Jun 2, 2014	Recording Date	Jun 17, 2014
Mortgage Due Date	Jun 1, 2024	Document Number	3308
Mortgage Amount	\$295,000.00	Mortgage Term	10 Years
Mortgage Loan Type	Conventional	Mortgage Deed Type	Deed Of Trust
Mortgage Information			

Mortgage Date	Dec 7, 2009	Recording Date	Dec 23, 2009
Document Number	6060	Mortgage Amount	\$335,000.00
Mortgage Loan Type	Private Party Lender	Mortgage Deed Type	Deed Of Trust

Previous Owner

Rody L Ryon Jan 1, 2008 - Dec 31, 2008

Ownership Details

Universal Land Use Sale Date Residential Model Indicator Forest Dec 4, 2003 Property is Not Residential Property Indicator Absentee Indicator Owner Agricultural

Absentee(Mail And Situs Not =)

Rody L Ryon 1702 Water Lily Dr, Southlake, Texas, 76092

Seller

Record Owner

Currently Owned Property #4

Original Stamford

101 W Moran St Stamford, Texas, 79553

2275 sq/ft

Assessed Value	Tax Amount
\$1,710.00	\$58.85
2020	2020

Current Owner Gregory B Westfall Jan 1, 2020 - Dec 31, 2020

Property Details

Living Sq. Ft	Land Sq. Ft	APN#	Туре
2275	4879	R28126	Warehouse
Descente Males			
Property Value			
Land Value	Improvement Value	Assessed Value (2020)	Tax Amount (2020)
\$1,500.00	\$210.00	\$1,710.00	\$58.85

Assessed Value

2008 - 2020				
2008	2009	2010	2011	2012
\$1,500.00	\$1,500.00	\$1,500.00	\$2,540.00	\$2,540.00
2013	2014	2016	2017	2018
\$1,670.00	\$1,670.00	\$1,670.00	\$1,670.00	\$1,670.00
2019	2020			
\$1,710.00	\$1,710.00			

Ownership History

Current Owner

Gregory B Westfall

Jan 1, 2013 - Dec 31, 2013

Ownership Details

Universal Land Use	Warehouse	Property Indicator	Warehouse
Sale Date	Apr 3, 1997	Absentee Indicator	Absentee(Mail And Situs Not
Residential Model Indicator	Property is Not Residential	Owner	Gregory B Westfall 1400 W Abram St, Arlington,

Seller

Joy W Adams Jewell Westfall ot =)

۱, Texas, 76013

Previous Owner

Adams Joy Westfall & William Jake Westfall Exec Decd Jan 1, 2011 - Dec 31, 2011

Universal Land Use Sale Date Owner

Seller

Warehouse Apr 3, 1997 Adams Joy Westfall & William Jake Westfall Exec Decd Rr 17 Box 444, Fort Worth, Texas, 76126 Jewell Westfall Property Indicator Residential Model Indicator Owner Relationship Type Warehouse Property is Not Residential Deceased

Previous Owner

Adams Joy Westfall

Jan 1, 2010 - Dec 31, 2010

Ownership Details

Universal Land Use Sale Date Owner Commercial (Nec) Apr 3, 1997 Adams Joy Westfall Rr 17 Box 444, Fort Worth, Texas, 76126 Jewell Westfall Property Indicator Residential Model Indicator Owner Relationship Type Commercial Property is Not Residential Deceased

Seller

Previous Owner

Joy Westfall Adams

Jan 1, 2008 - Dec 31, 2008

Ownership Details

Universal Land Use Sale Date Owner

Seller

Commercial (Nec) Apr 3, 1997 Joy Westfall Adams Rr 17 Box 444, Fort Worth, Texas, 76126 Jewell Westfall Property Indicator Residential Model Indicator Owner Relationship Type Commercial Property is Not Residential Deceased

Currently Owned Property #5

415 Hazelwood Dr W Fort Worth, Texas, 76107

Mortgage Amount

\$202,500.00 Aug 23, 1996 Sale Amount \$269,325.00 Aug 21, 1996 Current Owner Gregory Westfall Mollee B Westfall Aug 23, 1996

Property Details APN# 34565-00-054-00-028-000-00

Type Street; Address Contains A Valid Primary Number Range.

Ownership History

Current Owner

Gregory Westfall

Mollee B Westfall

Aug 23, 1996

Ownership Details

Mortgage Deed Type

Sale Date	Aug 21, 1996	Resale New Construction	Resale
Recording Date	Aug 23, 1996	Absentee Indicator	Situs Address Taken From Sales Transaction - Determined Owner Occupied
Residential Model Indicator	Based On Zip Code and Value Property is Residential	Deed Securities Category	Resale, Mortgaged Purchase, Residential (Modeled)
Sale Amount	\$269,325.00	Title Company	RATTIKIN TITLE CO.
Owner	Gregory Westfall Mollee B Westfall 415 Hazelwood Dr W, Fort Worth, Texas, 76107	Owner Relationship Type	Husband/Wife
Seller	Mcgown Jule G & Suzanne S		
Mortgage Information			
Mortgage Date	Aug 23, 1996	Recording Date	Aug 23, 1996
Mortgage Amount	\$202,500.00	Mortgage Loan Type	Conventional

PREVIOUSLY OWNED PROPERTIES

Deed Of Trust

Elijah Henning A-344 337 Country Ln San Antonio, Texas, 78209		Current Owner Alan Wiethorn May 8, 2019		
Assessed Value	Mortgage Amount	Sale Amount	Tax Amount	
\$175,000.00	\$244,000.00	\$305,000.00	\$3,016.30	
2018	May 8, 2019	May 6, 2019	2018	
erty Details				
d Sq. Ft	APN#	Туре		
1600	R000019882	Vacant		

\$175,000.00

Assessed Value (2018) \$175,000.00 Tax Amount (2018) \$3,016.30

Assessed Value

2008 - 2018				
2008	2009	2010	2011	2012
\$3,470.00	\$2,980.00	\$2,980.00	\$2,980.00	\$3,190.00
2013	2014	2015	2016	2017
\$3,190.00	\$3,190.00	\$140,000.00	\$140,000.00	\$175,000.00
2018				

Ownership History

Current Owner

Alan Wiethorn

May 8, 2019

\$175,000.00

Ownership Details

Document Number Sale Code Sale Date Recording Date Deed Securities Category Title Company Seller	2541 Estimated May 6, 2019 May 8, 2019 Resale, Mortgaged Purchase, Residential (Modeled) CROSS TIMBERS TITLE CO Bennett Jason K & Michelle	Universal Land Use Property Indicator Resale New Construction Residential Model Indicator Sale Amount Owner	Agricultural (NEC) Vacant Resale Based On Zip Code and Value Property is Residential \$305,000.00 Alan Wiethorn 4978 County Road 337, Dublin, Texas, 76446
Mortgage Information			
Mortgage Date Mortgage Due Date Mortgage Amount Mortgage Deed Type Mortgage Information	May 6, 2019 Nov 6, 2019 \$244,000.00 Deed Of Trust	Recording Date Document Number Mortgage Term	May 8, 2019 2541 1 Years
Mortgage Date Mortgage Due Date Mortgage Amount Mortgage Deed Type	May 6, 2019 Nov 6, 2019 \$244,000.00 Deed Of Trust	Recording Date Document Number Mortgage Term	May 8, 2019 2541 1 Years
Mortgage Information			
Mortgage Date Mortgage Due Date Mortgage Amount Mortgage Deed Type	May 6, 2019 Nov 6, 2019 \$244,000.00 Deed Of Trust	Recording Date Document Number Mortgage Term	May 8, 2019 2541 1 Years

Previous Owner

Jason K Bennett Michelle Bennett Mar 9, 2018

Ownership Details

Document Number	1152	Universal Land Use	Agricultural (NEC)
Property Indicator	Agricultural	Sale Date	Mar 1, 2018
Resale New Construction	Resale	Recording Date	Mar 9, 2018
Residential Model Indicator	Based On Zip Code and Value Property is Not Residential	Deed Securities Category	Resale, Cash Purchase
Title Company	KING TITLE CO INC	Owner	Jason K Bennett Michelle Bennett 11515 Quail Hollow Ln, Houston, Texas, 77024
Seller	Greg Westfall		
Mortgage Information			
Recording Date	Mar 9, 2018	Cash Purchase	Yes
Document Number	1152		
Mortgage Information			
Recording Date	Mar 9, 2018	Cash Purchase	Yes
Document Number	1152		
Mortgage Information			
Recording Date	Mar 9, 2018	Cash Purchase	Yes
Document Number	1152		
Previous Owner			
Greg Westfall Feb 25, 2014			
Ownership Details			
Document Number	980	Universal Land Use	Agricultural Land
Property Indicator	Vacant	Sale Date	Feb 20, 2014
Resale New Construction	Resale	Recording Date	Feb 25, 2014
Residential Model Indicator	Based On Zip Code and Value	Deed Securities Category	Resale, Cash Purchase
Title Company	Property is Not Residential KING ABSTRACT	Owner	Greg Westfall 1400 W Abram St, Arlington,
			Texas, 76013
Seller	Jackson Dale & Pamela D		
Mortgage Information			
Recording Date	Feb 25, 2014	Cash Purchase	Yes
Document Number	980		
Mortgage Information			
Recording Date	Feb 25, 2014	Cash Purchase	Yes
Document Number	980		
Mortgage Information			
Recording Date	Feb 25, 2014	Cash Purchase	Yes
Document Number	8 88		
Doodmont Number	980		

Previous Owner

Dale Jackson Jan 1, 2008 - Dec 31, 2008

Ownership Details

Universal Land Use Sale Date Owner Agricultural Land Jan 30, 2001 Dale Jackson Po Box 100, Clayton, Oklahoma, 74536 Property Indicator Residential Model Indicator Seller Vacant Property is Not Residential

Johnny M Johnson Record Owner

VEHICLES OWNED OR DRIVEN

Toyota Tacoma

Vehicle Identification Number (VIN) 5TFLU4EN0BX012835

Toyota Rav4

Vehicle Identification Number (VIN) JTMZK31V275015044

Toyota 4runner

Vehicle Identification Number (VIN) JTEBU5JR4C5100368

Criminal Records

DISCLAIMER: The criminal record information contained in our reports may not be 100% accurate or complete. This is because the information is pulled from records maintained by government agencies and the information contained in those records may not be 100% accurate or complete. Please use this information as a starting point for your own due diligence and investigation.

Our extensive public records search did not uncover arrest or criminal records information for Gregory B Westfall.

How did we search for Gregory B Westfall's data?

We scanned for Gregory B Westfall's name among hundreds of millions of records from local, state, and federal databases in all 50 states. Why didn't anything show up?

- 1 Some counties and states don't disclose certain information about arrest or criminal records.
- 2 Gregory B Westfall might not have a criminal or arrest record!
- 3 Gregory B Westfall's record is still being processed in their county.

Sex Offender Information

This section displays the names, locations, and offenses of individuals charged with sex crimes living in close proximity to the locations associated with the subject of this report. Individuals listed below may have been charged with sex crimes as indicated. We make no representation as to the current status of these individuals. Some individuals listed below may no longer be required to register or report to state sex offender registries.

Nearby

415 Hazelwood Dr W, Fort Worth, TX 76107-1579



Jimmie Elden Ingram-li, 48

Location Details 1418 Circle Park Blvd, Ft Worth, TX 76164-9162



Albert H Smith, 65

Location Details 2213 Capri Dr Apt 217, Fort Worth, TX 76114-1955

Charge/Offense Interstate promotion child porn.



Keith Wayne Grayson, 55

Location Details Fort Worth, TX 76114

Charge/Offense Sexual assault.

Charge/Offense



Steven Robert Burris, 52

Location Details 5132 Kessler Rd, River Oaks, TX 76114-2665

Charge/Offense Indecency with a child sexual contact.



Robert Lee Pierce, 73

Location Details 5812 Bonnell Ave, Fort Worth, TX 76107-6621



Aggravated sexual assault of a child.

Robert Jonathan Washington, 53

Location Details 5316 Farnsworth Ave, Fort Worth, TX 76107-7509

Aggravated sexual assault of a child.

Charge/Offense

Offense Code TX2916745



Charge/Offense Sexual assault of a child.



Vidal Marquez, 48

Location Details 1420 Long Ave, River Oaks, TX 76114-2604

Peter Alexander Fen-

ton, 63

Location Details

5326 Libbey Ave, Fort

Worth, TX 76107-7132



Charge/Offense Indecency with a child sexual contact.



Valentin Molinar Leyva, 67

Edwin Kenneth Tuck-

2213 Capri Dr Apt 204, Fort Worth, TX 76114-1954

er, 84

Location Details

Location Details 4025 Lovell Ave, Fort Worth, TX 76107-5523

Charge/Offense Aggravated sexual assault of a child.



Dennis A Matthews-, 69

Location Details Last Reported Address -Out Of State, Fort Worth, TX 76107





Indecent liberties w child u 14.

Charge/Offense

Patrick Anthony Martin, 54

Location Details 4700 Wellesley Ave Apt 102, Fort Worth, TX 76107-6119

Offense Code FL41696



Charge/Offense Indecency with a child sexual contact.

Cody Daniel Webb-, 24

Location Details 5128 Bonnell Ave, Fort Worth, TX 76107-6024

> Charge/Offense Indecency with a child by exposure.

Sylvester C Abrego-, 34

Location Details

1317 Lee Ave Apt A, Fort Worth, TX 76164-9177



Peter Rodriquez, 64

Location Details 2408 Lee Ave, Ft Worth, TX 76164-8032



Elvis Maurice Pulpers, 62

Location Details 600 N Henderson St Apt 145, Fort Worth, TX 76107-1417

Charge/Offense Aggravated sexual assault of a child.



Theodore Dennis Menelly, 66

Location Details 2213 Capri Dr Apt 202, Fort Worth, TX 76114-1954 Offense Code TX17631670



Micheal Christopher Young, 50

Location Details 2308 N Houston St Apt 6, Fort Worth, TX 76164-8157

Charge/Offense Indecency with a child sexual contact.



Nicholas Joseph Muhl, 42

Location Details 3823 Pershing Ave, Fort Worth, TX 76107-4530



Michael Manglona-, 41

Location Details 6120 Saint Johns Ln, Fort Worth, TX 76114-3122

Dennis Wayne

1658 Long Ave, River

Oaks, TX 76114-2246

Neuharth, 77

Charge/Offense Sexual assault.

Offense Code TX14908578



Charge/Offense Sexual assault.

Collins Nyoteyo Nyangau, 28

Location Details 840 Cody Ct, River Oaks, TX 76114 Charge/Offense

Second degree criminal sexual conduct/victim is under the age of 16.



Charge/Offense Sexual performance of a child employ/induce/authorize.



Milton Dean Holloman, 73

Location Details 2401 Ellis Ave Apt 1, Fort Worth, TX 76164-8182

Charge/Offense Burglary habitation intend sex offense.



Jerry Dale Thoms, 63

Location Details 6200 Lieutenant Barnett Rd, Ft Worth, TX 76114



Charge/Offense Indecency with a child sexual contact.



Jerrell Deshay Walker, 46

Location Details 600 N Henderson St, Fort Worth, TX 76107-1417

Charge/Offense Indecency with a child sexual contact.



John W Jackson, 56

Location Details 600 N Henderson St, Fort Worth, TX 76107-1417

Charge/Offense Indecency with a child sexual contact.



Marcus Beavers, 24

Location Details 2703 Nw Loraine St, Fort Worth, TX 76106-5253


Charge/Offense Online solicitation of a minor under 14.



Offense Code TX6566675

Charge/Offense

Sexual assault of a child.



Offense Code TX4264033 Robert Chazarretta, 47

Location Details 600 N Henderson St, Fort Worth, TX 76107-1417

Robert Flores Alvear, 73

Location Details

600 N Henderson St, Fort Worth, TX 76107-1417

Ronald Ray Gray, 84

Location Details 600 N Henderson St, Fort Worth, TX 76107-1417



Ricardo Sauceda Vargas, 58

Location Details 600 N Henderson St. Fort Worth, TX 76107-1417

James David Sheeds, 64

Location Details 600 N Henderson St, Fort Worth, TX 76107-1417

Charge/Offense Criminal sexual conduct 1st deg force.



Charge/Offense

Samuel Villarreal, 59

Location Details 600 N Henderson St, Fort Worth, TX 76107-1417

Charge/Offense Aggravated sexual assault of a child.



Charge/Offense

Anthony Lynn Stidham, 60

Location Details 600 N Henderson St, Fort Worth, TX 76107-1417

Indecency with a child sexual contact.



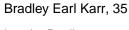
John Houston Turner, 292

Location Details Out Of State, Fort Worth, AR 76107



Aggravated kidnapping bi/sexual abuse.

Charge/Offense Child pornography military.



Location Details 600 N Henderson St, Fort Worth, TX 76107-1417

Charge/Offense Sexual assault child.



Adam Buddy William Holloway, 42

Location Details 1311 Lincoln Ave, Fort Worth, TX 76164-9094

Charge/Offense Statutory rape/second degree.



Charge/Offense Indecent exposure.

Larry Portillo, 54

Location Details 1414 Circle Park Blvd, Fort Worth, TX 76164-9162



Ira Cole, 75

Location Details 2213 Capri Dr Apt 108, Fort Worth, TX 76114-1953



Charles Leroy Spinks, 85

Location Details 2213 Capri Dr Apt 209, Fort Worth, TX 76114-1955

Charge/Offense Sexual assault of a child.



Ronald Wayne Smith, 65

Location Details 600 N Henderson St, Fort Worth, TX 76107-1417 Offense Code TX16954584

Charge/Offense

Sexual assault of a child.



Steven Andrew Stratton, 49

Location Details 1329 S Lake St, Fort Worth, TX 76104-4334

Charge/Offense Aggravated sexual assault of a child.



Rafael Hernandez-, 52

Location Details 4316 Diaz Ave, Fort Worth, TX 76107-6315



Cary Lynn Nichols, 73

Location Details 2213 Capri Dr Apt 107, Fort Worth, TX 76114-1953

Charge/Offense Indecency with a child sexual contact.



Ronald Curtis Heston, 68

Location Details 704 W Northside Dr, Fort Worth, TX 76164-8860

Charge/Offense Indecency with a child sexual contact. Charge/Offense Sexual assault of a child.



Charge/Offense Indecency with a child sexual contact.

Raymond Olivo Cabello, 53

Location Details 1804 Gould Ave, Fort Worth, TX 76164-8607



Darryl Robert Henderson, 46

Location Details 600 N Henderson St, Fort Worth, TX 76107-1417

Charge/Offense Aggravated sexual assault of a child.



Darrell Woodson, 33

Location Details 600 N Henderson St, Fort Worth, TX 76107-1417



Charge/Offense Sexual assault of a child.



416 Harrold St Apt 1249, Fort Worth, TX 76107-2724

Matthew Aaron Shaf-

fer, 41

Location Details

Prentiss V Perry, 59

Location Details Fort Worth, TX 76107

Charge/Offense Aggravated sexual assault of a child.



Paul Jr Ibarra, 58

Location Details 600 N Henderson St, Fort Worth, TX 76107-1417



Offense Code TX11816477

Charge/Offense

Sexual assault.

Mykole Jmoul Cleveland, 28

Location Details 600 N Henderson St, Fort Worth, TX 76107-1417

Charge/Offense Sexual assault of a child.



Offense Code TX6245392

Edward Christian Luna, 35

Location Details 4828 Lovell Ave, Fort Worth, TX 76107-5327



Charge/Offense Sexual assault of a child.

Derric Keith Jones, 43

Location Details 4821 Locke Ave Apt 4, Fort Worth, TX 76107-5303



James K Burrus, 62

Location Details Nonresident Offender, Fort Worth, TX 76107



Charge/Offense Sexual assault.

Charge/Offense

Roger Glenn Taylor-, 61

Location Details 4805 Locke Ave Apt 105, Fort Worth, TX 76107-5302

Charge/Offense

(indecency with a child /sexual contact)/any other offense commit-ted in another jurisdiction, which would be considered one of the offenses in section 45-33-23(g) in mississippi.



Tommy Yount, 82

Location Details 6048 Walnut Dr, Fort Worth, TX 76114-3129



John Robert Schimmel, 84

Location Details 1600 Texas St Apt 1908, Fort Worth, TX 76102-1360

Charge/Offense Sexual assault.

Offense Code

TX13504794



James Randall Wilhelm, 57

Location Details 600 N Henderson St, Fort Worth, TX 76107-1417



Indecency with a child by exposure.

Offense Code TX15014906



Garon Ryan Chatterton, 29

Location Details 600 N Henderson St, Fort Worth, TX 76107-1417

Adam Rene Godinez, 38

Location Details 1411 N Jones St, Fort Worth, TX 76164-9231

Charge/Offense Indecency with a child sexual contact.

John Patrick Chicoine, 47

Location Details 1850 Jacksboro Hwy Apt 16, Fort Worth, TX 76114-2327

> Offense Code TX5211541



Charge/Offense Aggravated sexual assault.



Demontae Jovan Watson, 31

Location Details 600 N Henderson St, Fort Worth, TX 76107-1417

Eddie E Brackens, 62

Worth, TX 76107-1417

Location Details 600 N Henderson St, Ft



Charge/Offense Aggravated sexual assault of a child.



Charge/Offense Sexual assault of a child.



William Jackson

Gatlin, 59

James Leemone Walden, 46

Location Details 600 N Henderson St, Fort Worth, TX 76107-1417

Charge/Offense Board or court ordered/interstate compact registration.



Jonathan Fitzgerald Reynolds, 46

Location Details 4821 Locke Ave Apt 6, Fort Worth, TX 76107-5303

Charge/Offense Aggravated sexual assault of a child.



Lonnie Willie Manning, 64

Location Details 554 S Summit Ave Apt 212a, Fort Worth, TX 76104-2042



Donald Quinn, 61

Location Details 5409 Houghton Ave, Fort Worth, TX 76107-6701

Charge/Offense Indecency with a child by exposure.

Danny Lee Turner, 70

Location Details 900 W Leuda St, Fort Worth, TX 76104-3002

Charge/Offense Indecency with a child sexual contact.

Charge/Offense Sexual assault of a child.



James R Pericone, 55

Location Details 1601 River Run Apt 211, Fort Worth, TX 76107-6509



Jacob M Bouloy, 33

Location Details 1601 River Run Apt 202, Fort Worth, TX 76107-6509

Charge/Offense Indecency with a child sexual contact.

Indecency with a child sexual contact.



Christopher Rich Rasmussen, 36

Location Details 1201 S Lake St Apt 205, Fort Worth, TX 76104-4381 Charge/Offense Online solicitation of a minor sexual conduct.



Lorenzo Walker, 43

Location Details 5401 Goodman Ave, Fort Worth, TX 76107-7013

Charge/Offense Aggravated sexual assault of a child.



Charge/Offense

Alex Renard Reel, 45

Location Details 2213 Capri Dr Apt 103, Fort Worth, TX 76114-1953

Charge/Offense Sexual assault 3rd deg.



Offense Code TX19133297 Joseph Lamar Simmons, 33

Location Details 1227 Lincoln Ave, Fort Worth, TX 76164-9098



Charge/Offense

Charge/Offense Indecency with a child sexual contact.

Board or court ordered/interstate compact registration.

Albert Rocha, 52

Location Details 600 N Henderson St, Ft Worth, TX 76107-1417

Jesus Rivera Rodriguez, 46

Location Details 1704 Lagonda Ave, Fort Worth, TX 76164-8835



Renard Clifton Jett-, 27

Location Details 704 W Northside Dr, Fort Worth, TX 76164-8860



Chad Michael Heiner, 45

Location Details 2105 Loving Ave, Fort Worth, TX 76164-7812

Richard Allen Kelly-

600 N Henderson St, Fort Worth, TX 76107-1417

Location Details

, 67

Charge/Offense Indecency with a child sexual contact.



Ruben Casarez, 54

Location Details 5435 Libbey Ave, Fort Worth, TX 76107-7026

Charge/Offense Aggravated sexual assault of a child.

Charge/Offense

Sexual assault.

Ahsley Rae Ortega-, 35

Location Details 1428 Long Ave, River Oaks, TX 76114-2604 Charge/Offense Unlawful sex activity w certain minor.



Offense Code

TX4382870



Roert Michael Fowler, 39

Location Details 2304 N Houston St Apt 3, Fort Worth, TX 76164-8156

Charge/Offense Indecency with a child sexual contact.



Charge/Offense Indecency with a child sexual contact.

Brandon Hollis, 50

Location Details 3909 Ohio Garden Rd Apt 45a, Fort Worth, TX 76114-2382

Charge/Offense Indecency with a child by exposure.

no image

Bradley Keith Dishman, 45

Location Details 600 N Henderson St, Fort Worth, TX 76107-1417



Charge/Offense Rape in the 2nd degree.



Jason Everton Jones, 40

Robert Ernest

Williams, 67

Location Details

2415 Clinton Ave Apt 103,

Fort Worth, TX 76164-8129

Location Details 1015 Roberts Cut Off Rd Apt 6, River Oaks, TX 76114-2842



Charge/Offense Indecency with a child sexual contact.



Wyart Earl Thomas-, 56

Adrian Elias Rivera-

304 Nw 23rd St Apt 101c, Fort Worth, TX 76164-8116

Location Details

, 24

Location Details 2621 Prospect Ave, Fort Worth, TX 76164-7048

Offense Code TX5558358

Offense Code

TX18576226



Alex F Arambula, 23

Location Details 2402 Chestnut Ave, Fort Worth, TX 76164-7957

Columbus Beaux

2521 Pearl Ave, Fort Worth,

Constance, 64

Location Details

TX 76164-6922



Indecency with a child sexual contact.

Charge/Offense

Anthony Muniz, 23

Location Details 1700 Belmont Ave, Fort Worth, TX 76164-8728

Charge/Offense Aggravated sexual assault of a child.



Charge/Offense Aggravated sexual assault. James Earl Mc-Gilbert, 51

Location Details 1850 Jacksboro Hwy Apt 17, Fort Worth, TX 76114-2327

3

Charge/Offense Indecency with a child sexual contact.



Aggravated sexual assault.

Charge/Offense

Timothy Aundra Gray, 53

Location Details 1955 Prairie Ave, Fort Worth, TX 76164-8645

Richard Vicente Mar-



Charge/Offense Sexual assault.



John Daniel Wilson-, 50

Harold Dewayne Jenkins, 57

2401 Ellis Ave Apt 14, Fort Worth, TX 76164-8191

Location Details

Location Details 6132 Sundown Dr, Fort Worth, TX 76114-3126

2305 Lee Ave, Ft Worth, TX 76164-8031

Location Details

tinez, 70

Charge/Offense Indecency with a child sexual contact. Charge/Offense Aggravated sexual assault of a child.

Business Profiles

This section includes business related information that we have found on this person such as business affiliations or employment history.

Our extensive public records search did not uncover businesses information for Gregory B Westfall.

13% of Americans Own Their Own Business.

Social Profiles

This section contains possible online profiles and articles for the subject of this report.

Current Job:

LINKEDIN

Greg Westfall

gregwestfall Usernames: gregwestfall

Related URLs http://www.linkedin.com/i... https://www.linkedin.com/...

Certifications Board Certified In Criminal Law Attorney at The Westfall Firm

Previous Jobs: Of Counsel at Hill Gilstrap PC Attorney at Westfall, Platt, Cutrer & Paschall

Attorney at Kearney & Westfall Attorney at Law

User's ID 42/314/4a7@linkedin

150074047@linkedin #4a731442@linkedin

Skills

Civil Litigation Appeals Trials **Product Liability Class Actions** Torts Personal Injury Litigation Wrongful Death Public Liability **Business Litigation** Personal Injury Automobile Accidents Medical Malpractice Jury Selection **Trial Management Trial Practice Civil Litigation** Appeals Trials Product Liability **Class Actions** Torts Personal Injury Litigation Wrongful Death **Public Liability Business Litigation** Automobile Accidents Medical Malpractice Jury Selection **Trial Management Trial Practice**

Education:

Doctor of Law (J.D.) from Texas Tech University School Of Law Bachelor of Business Administration (BBA) from The University Of Texas At Arlington

Organization

Texas Criminal Defense Lawyers Association

Title

Trial Lawyer, Of Counsel To Hill Gilstrap PC

Addresses:

Arlington, Texas Fort Worth, Texas

Volunteering

Mission Worker At All Saints' Episcopal Church, Fort Worth

Connections

500+ Connections



Gregory Westfall

http://www.avvo.com/attorneys/48161/experience.html Current Job: Education: Attorney at 910 Mallick Tower law from Texas Tech University

Addresses: 1 Summit Avenue, Fort Worth, Texas, 76102

AMAZON

Gregory Westfall

http://www.amazon.com/wishlist/21P8UM2G5G1T7

USA BUSINESS CONTACT

Greg Westfall

Current Job: executive officer Addresses: 101 Summit Avenue, Fort Worth, Texas, 76102

USA BUSINESS CONTACT

Greg Westfall

Current Job: Chief Executive Addresses: 101 Summit Avenue, Fort Worth, Texas, 76102

TFID.TAMU.EDU

http://tfid.tamu.edu/CountyDocuments/Region8/8th%20Administrative%20Region%20Death%20Penalty%20Counsel.pdf

Tags

Arlington, Counsel, Aol, Cell, Death Penalty, Administrative Region, Main Street, West Vickery, FIRST/SECOND, Wes, APPEALS, CONV, Summit Avenue, JOHN, BALL, Street Suite, MOORE, Second Street

Preview 222 West Exchange Avenue Suite 200. Fort Worth 76106 (817) 625-8081 ... (817) 821-7570 Cell. Westfall@wpcfirm.com. FIRST AND SECOND. YOUNG, DANIEL L. 2630 West

TICKLETHEWIRE.COM

http://www.ticklethewire.com/wp-content/uploads/2008/10/holyland-defense10-13.pdf

Tags

Money Laundering, Conspiracy, F. 2d, Ghassan Elashi, Financial Transactions, Counts, Indictment, Evidence, Overt Acts, MOTION, DEFENDANTS, The Court, Marzook, F. Supp, Nadia, Double Jeopardy, Twenty-Two, Offense, Exhibit В

Preview UNITED STATES OF AMERICA. V. HOLY LAND FOUNDATION FOR. **RELIEF AND DEVELOPMENT (1)** Also ... Westfall@wpcfirm.com. AT-TORNEY. FOR. DEFENDANT. AB-DULRAHMAN. ODEH (08)

TCCDLA.COM

http://www.tccdla.com/ECFSAccessReport.aspx

Tags

James, Yahoo, Jim, Robert, Larry, Paul, John, Gmail, Johnson, Tom, Sbcglobal, Walker, Aol, Jack, Daniel, Earthlink, Swbell, Msn, Martin, Charter

Preview

4th Court Of Appeals - San Antonio. 5th Court Of Appeals - Dallas. 6th ... Westfall@wpcfirm.com. Whalen. James. Jwhalen@whalenlawoffice.com. Whitaker. Kyle. Kyle

MAHONINN.ORG

http://www.mahoninn.org/MemberBios/MemberID81.htm

Tags

Preview

Fort Worth, Texas, Greg, Summit Avenue, Barrister, Map, Schedule Of Events, Membership Directory, History, The Inns Of Court, Executive Committee, Officers, Standing Committees, Former Presidents

Fax: (817) 877-1710. Email: Westfall@wpcfirm.com. Barrister. Member Since 2008. Pupilage Group: 10. Copyright© 2005-2008 Eldon B. Mahon Inn Of Court

Fax: (817) 877-1710. Email: Westfall@wpcfirm.com. Barrister. Member Since 2008. Pupilage Group: 10. Copyright © 2005-2008 Eldon B. Mahon Inn Of Court

YOURHONOR.COM

http://www.yourhonor.com/dwi/sbm/updates/2005CCAUpdate.pdf

Preview

Tags

CCA, Crim, 3d, Offense, Evidence, Trial Court, Defendant Claims, Defense, Deadly Weapon, Texas Court Of Criminal Appeals, Court Of Appeals, LEXIS, Conviction, Plea, Motion, Rule, JURY CHARGE, Harm Westfall@wpcfirm.com. Www.wpcfirm.com. Presented By: GREG WESTFALL. BILL ... Board Certified, Criminal Law, Texas Board Of Legal Specialization. Board Of Directors

TCDLA.COM

http://www.tcdla.com/voiceforthedefense/voicearchives/2009/Oct09.pdf

Preview

Tags

Appellant, TCDLA, Law, Defendant, F.3d, Jury, Trial Court, CDLP, Texas, 2d, Judge, Seminar, Lawyer, Houston, Criminal Defense Lawyers, Crim, Offense, The Court

Register Online At Www.tcdla.com. Co-sponsored With The National College For DUI Defense ...

Westfall@wpcfirm.com. SIGNIFI-CANT DECISIONS REPORT ED-ITOR. Cynthia L

GREGWESTFALL.COM

http://www.gregwestfall.com/pdf%20files/COURT%20OF%20CRIMINAL%20APPEALS%20UPDATE%202006%20FINAL.pdf

Tags

Crim, 3d, Appeal, Motion, Evidence, Trial Court, Court Of Appeals, Jury, Offense, CCA Points, Defendant Said, Defense, Counsel, Rule, LEXIS, Appellant, Enhancements, Conviction

Preview

Westfall@wpcfirm.com. Www.wpcfirm.com. JOHN R. ROLATER, JR. Dallas ... Westfall@wpcfirm.com. Www.wpcfirm.com. EDUCATION: B.B.A. (Real Estate) With Highest Honors

TARRANTCOUNTY.COM

http://www.tarrantcounty.com/ecdc1/lib/ecdc1/8thAdministrativeRegionDeathPenaltyCounselJan2010.pdf

Tags

Counsel, Fort Worth, Weatherford, Death Penalty, McKinney, Administrative Region, HABEAS, Arlington, TX, RAY, FIRST/SECOND, ADAME, APPEALS, Aol, Derek, Denton, TX, N. Henderson St, JOHN Preview 222 W. Exchange Ave. Ste. 103. Fort Worth, TX 76164 (817) 625-8081 ... (817) 877-1710 FAX. Westfall@wpcfirm.com. FIRST/SEC-OND. YOUNG, DANIEL L. 3901 Race Street

LEXISNEXIS

Gregory Westfall

http://www.martindale.com/Profile/attorneys.aspx?alid=1658939&ft=1

Addresses: Fort Worth, Texas

USA BUSINESS

Greg Westfall

Current Job:

Addresses: 101 Summit Avenue, Fort Worth, Texas, 76102

USA BUSINESS CONTACT

Greg Westfall

Current Job: Chief Executive Addresses: 101 Summit Avenue, Fort Worth, Texas, 76102

USA BUSINESS CONTACT

Greg Westfall

Current Job: Chief Executive Addresses: 101 Summit Avenue, Fort Worth, Texas, 76102

AVVO

Gregory Westfall
http://www.avvo.com/attorneys/-48161.html
Current Job: Education:

Addresses:

AVVO.COM

https://www.avvo.com/amp/attorneys/48161.html

Addresses:

Texas

Title Lawyer Gregory Westfall Fort Worth, TX Attorney - Avvo

Contact 1701 River Run 1701 River Run Suite 801 Fort Worth, TX 76107 Office (817) 928-4222 Website Https://www.westfallsellers.com/ Message

Preview

AVVO.COM

https://www.avvo.com/attorneys/76107-tx-gregory-westfall-48161.html

Addresses: Texas Title Lawyer Gregory Westfall - Fort Worth, TX Attorney - Avvo Preview Contact 1701 River Run 1701 River Run Suite 801 Fort Worth , TX , 76107 Office (817) 928-4222 Website Https://www.westfallsellers.com/ Message Message

TARRANTCOUNTY.COM

http://www.tarrantcounty.com/ecdc1/lib/ecdc1/8thAdministrativeRegionDeathPenaltyCounse10-09.pdf

Tags

RAY, Fort Worth, BURNS, Cell, Weatherford, Counsel, Death Penalty, DANNY, N. Henderson St, FIRST/SECOND, Summit Avenue, Administrative Region, GORDON, CUMMINGS, FRED, Sbcglobal, West Vickery, APPEALS Preview 222 W. Exchange Ave. Ste. 103. Fort Worth, TX 76164 (817) 625-8081 ... (817) 877-1710 FAX. Westfall@wpcfirm.com. FIRST/SEC-OND. YOUNG, DANIEL L. 3901 Race Street

EMAIL OWNERS USA

Gregory Westfall

Addresses: 9225 W Landmark Street, Boise, Idaho, 83704

11543 Brownell Avenue, Plymouth, Michigan, 48170

101 Summit Avenue, Fort Worth, Texas, 76102

1400 W Abram Street, Arlington, Texas, 76013

415 Hazelwood Drive W, Fort Worth, Texas, 76107

83 Romaine Lane, Glenwood, Arkansas, 71943

PROFESSIONAL LICENSE

Gregory Westfall

USA MOBILE OWNERS

Greg Westfall

Addresses: 415 Hazelwood Drive W, Fort Worth, Texas, 76107 101 Summit Avenue, Fort Worth, Texas, 76102 83 Romaine Lane, Glenwood, Arkansas, 71943

AUTO OWNERS US

Gregory Westfall

Addresses:
415 Hazelwood Drive W, Fort
Worth, Texas, 76107

Auto Make Toyota TOYOTA Auto Model 4Runner TACOMA RAV4 Auto Vin JTEBU5JR4C5100368 5TFLU4EN0BX012835

JTMZK31V275015044

DOMAIN OWNER WW

Greg Westfall

Addresses: 4200 W Vickery Boulevard, Fort Worth, Texas, 76107 Associated Domain Artistkatewestfall.com

DOMAIN OWNERS US

Greg Westfall

Current Job:

Previous Jobs: Hill Gilstrap, PC Addresses: 1400 W Abram Street, Arlington, Texas, 76013

RESIDENTIAL CONTACTS

Gregory Westfall

Addresses: 415 Hazelwood Drive W, Fort Worth, Texas, 76107

Finances

This section includes financial information that we have found on this person such as bankruptcies, liens, judgments, foreclosures or evictions.

POSSIBLE UCC FILINGS

UCC Filing

Filing Type Filing Number

Filing Office

Original 130002036772 Filing Date Debtors Jan 18, 2013 JASON K BENNETT Address: 2712 Harlanwood Dr, Fort Worth, TX 76109 Born Apr 21, 1971 (Age 49) GREGORY B WESTFALL Address: 415 Hazelwood Dr W, Fort Worth, TX 76107 Born Feb 16, 2001 (Age 20) 1019 Brazos 5th Fl, Austin, TX 78701 KUBOTA CREDIT CORPO-RATION, U.S.A.

1025 Northbrook Pkwy, Suwanee, GA 30024

SECRETARY OF STATE/UCC DIVISION

Filing Office Address

Secured Parties